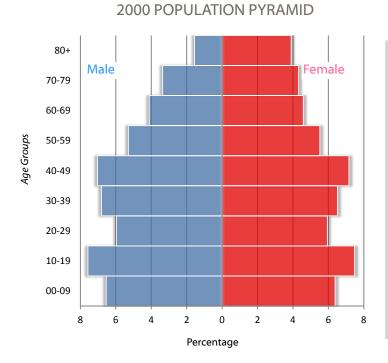
Dodge County, NE Stronger Economies Together Phase IV

PROFILE



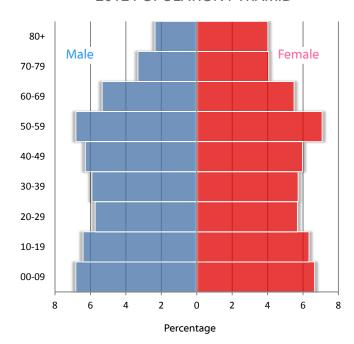
2012 POPULATION PYRAMID

2010

36,691

2000

36,160



Source: U.S. Census Bureau

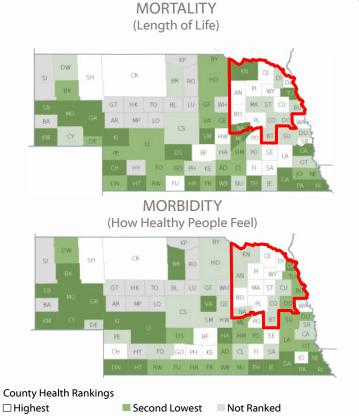
Total Population Source: U.S. Census Bureau

Components of Population Change 2000-2012		
TOTAL Change	-774	
Natural Increase	1,126	
International	309	
Domestic	-1,988	

Source: U.S. Census Bureau, Population Estimates; Pop. Change includes residual

Income & Poverty	2000	2011	
Median Household Income	\$38,857	\$46,246	
Poverty Rate (Individuals)	7.9	11.6	
Source: Small Area Income and Poverty Estimates			

Race/Ethnicity	2000	2012
White, Non-Hispanic	94.0	86.9
Black, Non-Hispanic	0.5	0.7
Other	1.4	2.0
Hispanic	4.1	10.5
Source: U.S. Census Bureau		



Second Highest

Source: University of Wisconsin Population Health Institute

Lowest

URDUE

2020

37,367

REGIONAL DEVELOPMENT

PURDUE REGIONAL DEVELOPMENT

EDUCATIONAL ATTAINMENT

Educational Attainment	2000	2011
Less than High School	16.5	14.8
High School	40.2	37.4
Some College	28.2	30.5
Bachelor's or More	15.0	17.3

Source: EMSI 2012.4

PUBLIC HEALTH

Life Expectancy, 2010

Gender	County	Region average
Male, years	75.6	76.5
Female, years	81.4	81.7

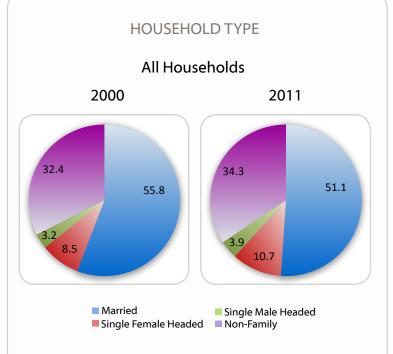
Sufficient Physical Activity, 2011

Gender	County	Region average
Male, %	50.0	54.3
Female, %	52.9	53.7

Obesity prevalence, 2011

Gender	County	Region average
Male, %	37.5	36.6
Female, %	37.0	37.0

Source: Institute for Health Metrics and Evaluation, University of Washington



Occupied Housing Units	2000	2011
Owner-Occupied	67.8	67.6
Renter-Occupied	32.2	32.4

Households	2000	2011
TOTAL Number	14,433	15,097
Avg. Persons	2.42	2.36

Source: U.S. Census Bureau